# Lovers Key – Bonita Beach Hurricane Recovery

#### FSBPA FEBRUARY 7, 2024

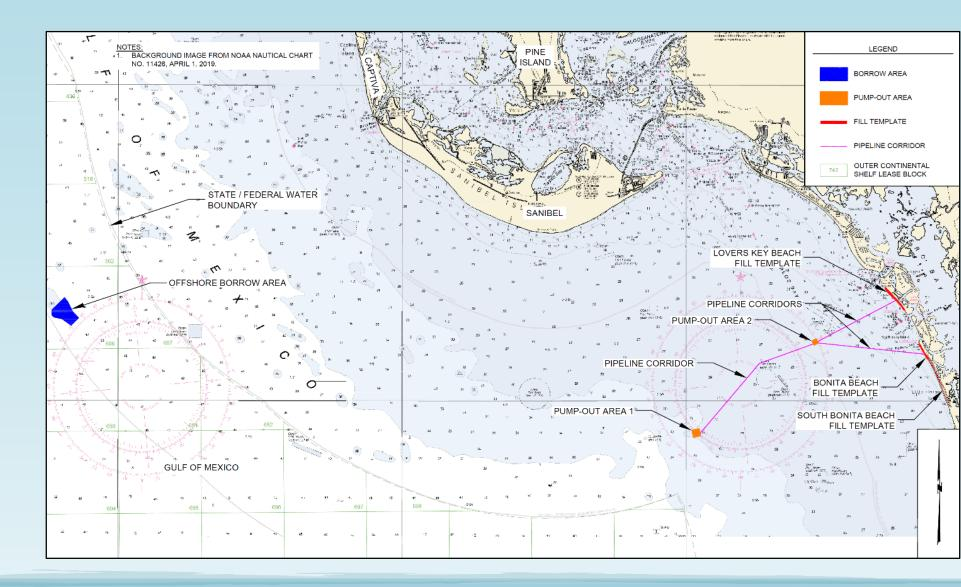




Michael Poff Vadim Alymov

## OUTLINE

- Hurricane Impacts
- Lovers Key
- Bonita Beach
- Agency
  Coordination
- Challenges



### HURRICANE IMPACTS

### HURRICANE IAN (2022)

- Fifth-strongest hurricane on record to strike the U.S.
- Cat 5 with maximum sustained winds of 160 mph
- Landfall near Cayo Costa on Sep. 28, 2022 at 3:05 PM EDT with maximum sustained winds of 155 mph



#### HURRICANE IMPACTS

## Tram & Pedestrian Bridge

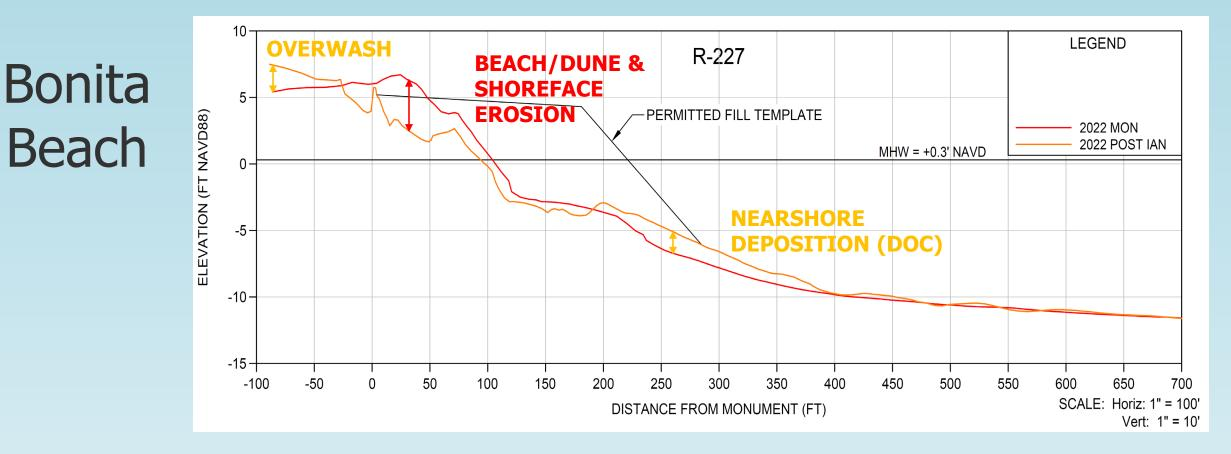


Lovers Key Aerial View Before (left) and After (right) Hurricane Ian Note Breach in Island

#### HURRICANE IMPACTS

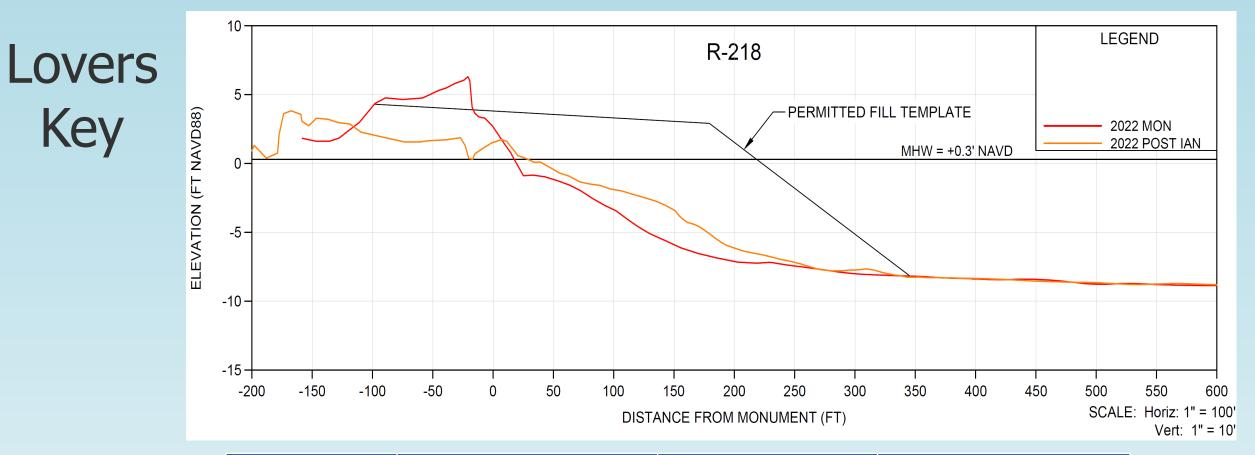


Bonita Beach Aerial View Before (left) and After (right) Hurricane Ian



SEGMENT	<b>DESCRIPTION</b> *	EROSION (CY)	DENSITY (CY/LF)
North	Managed-Cat G	9,810	-2.5
North	Managed-Template	37,720	-9.6
South	Natural	70,900	-7.4

\* Category G calculation to depth of closure (with background erosion) Template calculation within permitted template (with pro-rata background erosion) Natural beach calculation to MHW (with background erosion [net accretion])

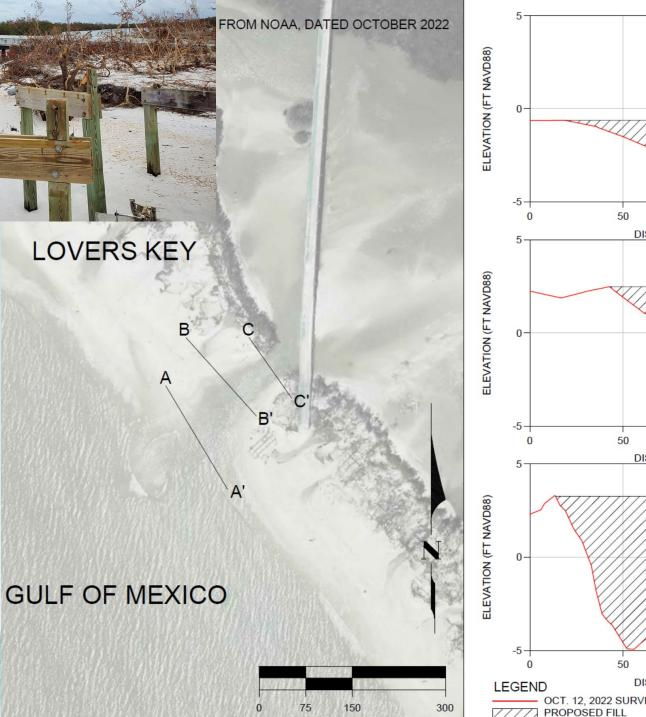


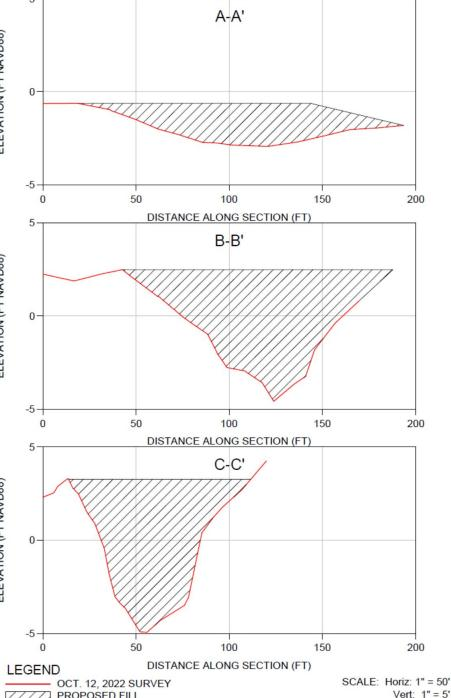
SEGMENT	<b>DESCRIPTION</b> *	EROSION (CY)	DENSITY (CY/LF)
Fill Limits	Managed-Cat G	27,540	-4.2
Breach		15,240	
Total		42,780	-6.6

\* Category G calculation to depth of closure (with background erosion)



#### Category G Assessment





#### Hurricanes Ian, Nicole & Idalia Combined Impacts

- Erosion Losses
  - 52,600 CY Category G Claim
  - 40,000 CY State of Florida Hurricanes Ian & Nicole Recovery Plan (Losses within Dune and Dry Beach in addition to Cat G claim)
  - Nicole & Idalia Volumes Losses Unquantified
- Damages to Park Infrastructure
  - Pavilions, Restroom, Boardwalks
  - Tram/Pedestrian Bridge (condemned)
  - Lost Direct Construction Access



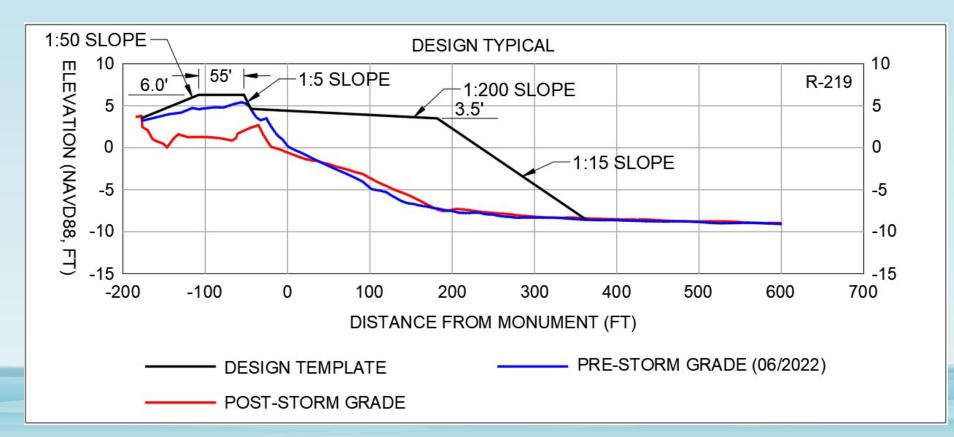
### Hurricanes Ian, Nicole & Idalia Combined Impacts

- Lovers Key Natural Resource Habitats
  - 37 Sea Turtle Nests (2023)
    - 105 False Crawls
    - 16 Nests Complete Washout
    - 12 Nests Washed Over
  - Lowering of Profile Inundations
    - 0% Hatch Success ~ Project Limits
    - 25% Hatch Success ~ Adjacent Beaches
- South Bonita Beach
  - 70,000 CY of Erosion Loss
  - Wiped out Dunes
  - Major Scouring / Property Damage



### LOVERS KEY REDESIGN

- Incorporate Recovery Components: EA, Permits, FEMA Cat G
- Restore Dune Feature
- Coordination with Parks Service



## BONITA BEACH – NORTH

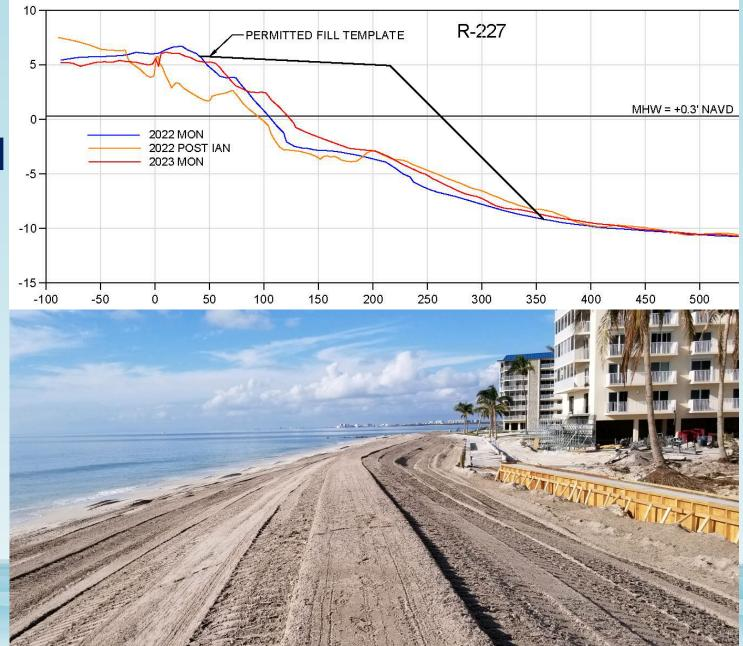
- Erosion Losses to Dry Beach ~ 38K CY
- County Aggressively Pursued Recovering, Screening, and Returning Sand to Bonita-North
  - Easements
  - ECL



### BONITA BEACH – NORTH

- Sand Recovery Efforts
  Offset Majority of Impact
- Terminal Groins Damaged





### **BONITA BEACH – SOUTH**

.9'

150'

200'

Historically Stable Beach

R-231

300

DISTANCE FROM MONUMENT (FT.)

4.9'

350

400'

450'

500'

10'

5'-

0'

-5'

100

5.5'

200'

250

MHW = +0.3' NAVD88

150

- ~ 71K CY of Dry Beach / Dune Loss (State Recovery Plan)
- Partner with County to Address **Impacts Concurrent with BB-N**

ELEV. (FT. NAVD88)

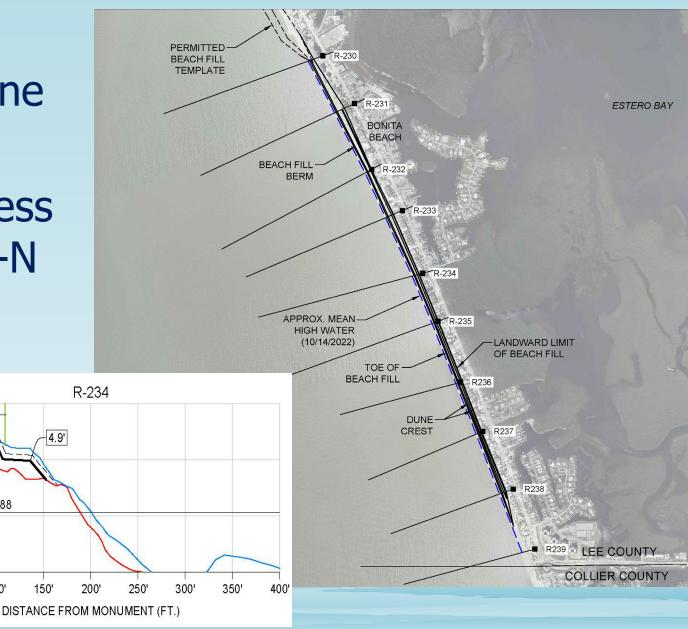
5'

0'

MHW = +0.3' NAVD88

50'

100'



#### AGENCY COORDINATION: STATE

- FDEP State Permit ~ Major Modification
  - Add OCS Sand Source
  - Enhance Bonita Beach Fill Design
  - Incorporate Hurricane Recovery
  - Incorporate Bonita Beach South
- FL Fish and Wildlife Conservation Commission
  - Coordinate Major Mod
  - Incidental Take Permit Application
    - Non-injurious Deterrents

#### AGENCY COORDINATION: STATE

- FDEP State Permit ~ Major Modification
  - Add OCS Sand Source
  - Enhance Bonita Beach Fill Design
  - Incorporate Hurricane Recovery
  - Incorporate Bonita Beach South
- FL Fish and Wildlife Conservation Commission
  - Coordinate Major Mod
  - Incidental Take Permit Application
    - Non-injurious Deterrents

### CHALLENGES

- Environmental Windows
- Time Frame Implementation
  - Other Projects in the County
- Multiple Funding Streams
  - Local-TDC & City of Bonita Springs
  - State-LGFR
  - State-Hurricane Recovery
  - FEMA-Category G Public Assistance
- Construction Easements
  - City of Bonita Springs
- LK Construction Access and Staging
- Terminal Groin Repair/Hazard Mit.

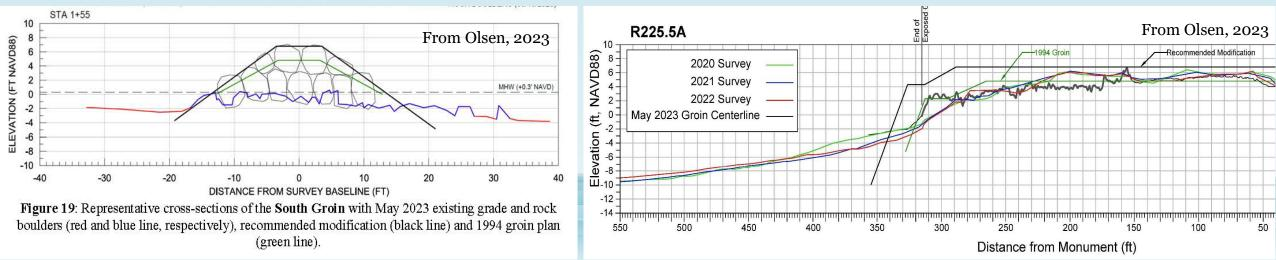


#### Lovers Key Construction Access & Staging



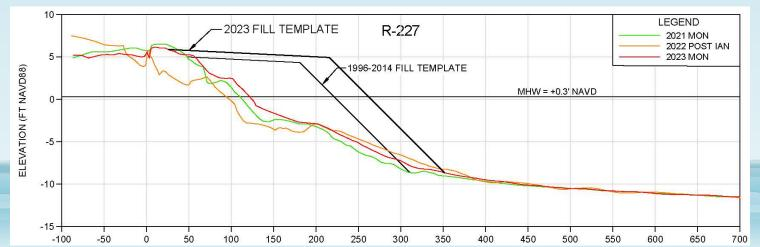
#### TERMINAL GROIN REPAIR

- Assessment & Recommendations for Bonita Beach Groin Repair (Kevin Bodge, Olsen Associates, 2023)
  - Repair groins and increase resiliency and their functionality
  - Improve structures' stability (storm durability) and keep up with SLR
    - 2-ft increase in elevation (50-yr horizon)
    - Extend seaward length ~ 18-20 ft
    - Increase armor stone size to 3-4 ft



#### THAT WAS THEN...THIS IS NOW

DATE	BONITA-N (CY)	BONITA-S (CY)	LOVERS KEY (CY)	TOTAL (CY)	PERCENT CHANGE
June 2021 (Design)	102,000	0	456,000	558,000	
November 2021 (Enhanced-Mod)	196,000	0	485,000	681,000	22%
December 2021 (BG Erosion-JCP)	234,000	0	551,000	785,000	41%
October 2022 (Post Ian)	272,000	71,000	594,000	937,000	68%
June 2023 (Annual Monitor)	234,000	70,000	646,000	950,000	70%



#### ACKNOWLEDGEMENTS

- Greg, Sean, Rachel, Anthony, Michael, Madison, Alex, & Lainie ~ FDEP
- Stephen Fleming, Michelle Gilbert, & Krista Sabin ~ USACE
- Jessica Mallindine, Jenn Steele, Brian Cameron, Carlos Alonso, & Jim Kendall ~ BOEM
- Bob Glassen & Dillon Irwin ~ FEMA Subject Matter Experts
- Jeffrey, Kristen, Amandie, Elijah, Kelley, Jorge, Augustine, Aaron, Rose, Bryon, Kenneth, Karl & Amanda ~ FEMA EHP and PDM
- Sarah Garvin ~ NMFS
- Brendan Myers ~ USFWS
- Alexis Cardas & Becky Schneider ~ FWC
- Kevin Bodge ~ Olsen Associates
- Matt Feeney ~ City of Bonita Springs
- Steve Boutelle & Mike Campbell ~ Lee County
- Cast and Crew of CEC