

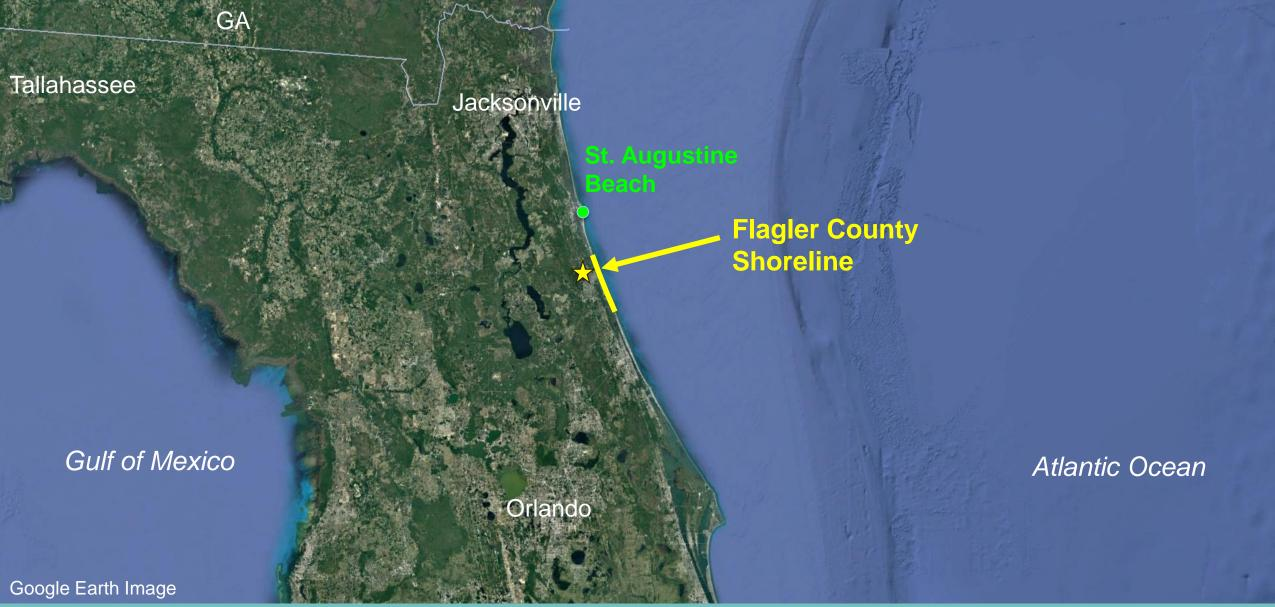


Post-Storm North County Dune Restoration – Flagler County, FL

Zachary Bedell, P.E. Olsen Associates, Inc.

Ansley Wren-Key, Ph.D. Flagler County, FL

Christopher G. Creed, P.E., D.CE Olsen Associates, Inc.









St. Johns County Marineland (R-2.3) **Washington Oaks Gardens State Park Hammock Communities Painters Hill** 18 Miles **Beverly Beach** (R-65)

City of Flagler Beach

Gamble Rogers
State Park

Volusia County









Atlantic

Ocean

4 miles



Washington Oaks Gardens State Park

Hammock Communities

Painters Hill

Beverly Beach (R-65)

City of Flagler Beach

Gamble Rogers

State Park

Volusia County







18 Miles

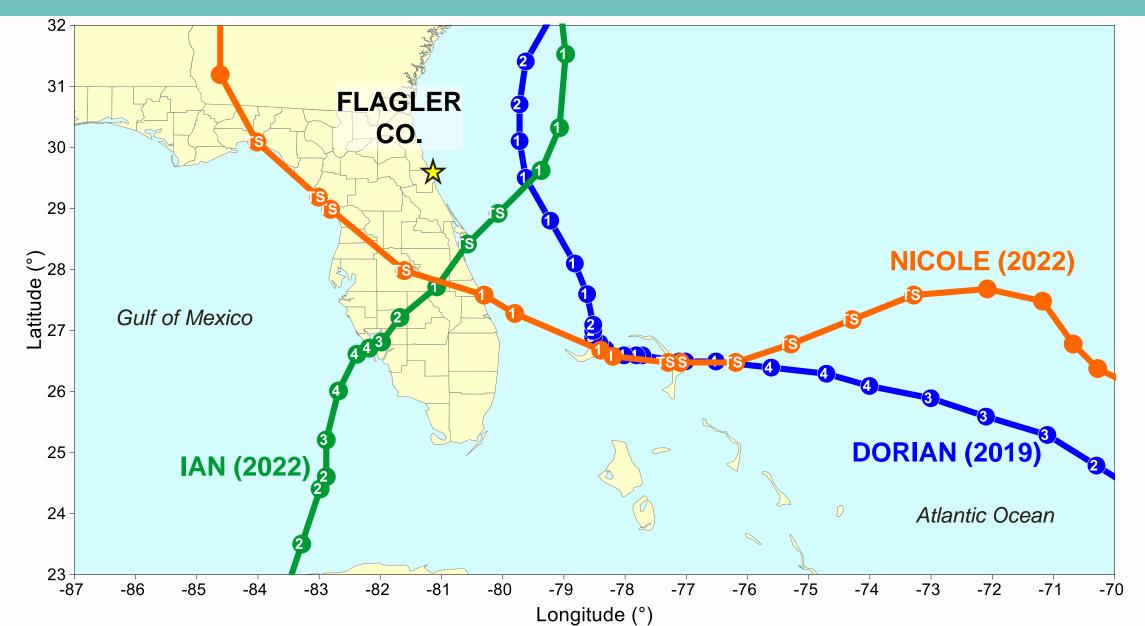
Google Earth Image





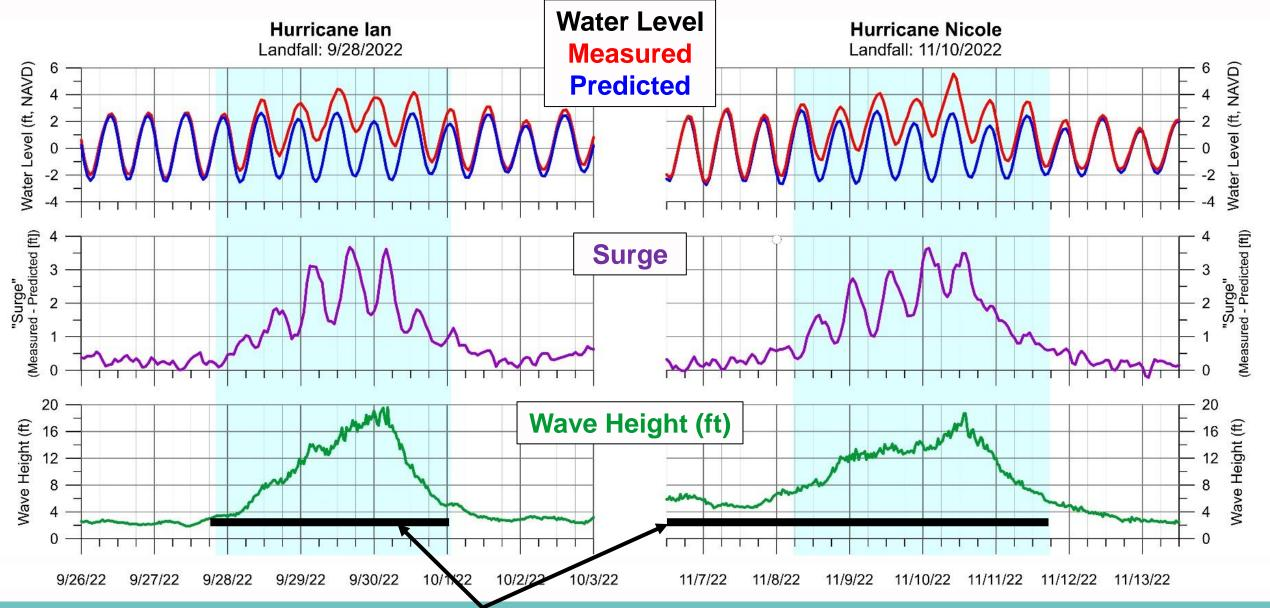


Flagler Storm History (2019-2022)













Nicole's effects were more prolonged than lan

Storm Conditions



Storm Impacts(Matanzas Shores, R-7)



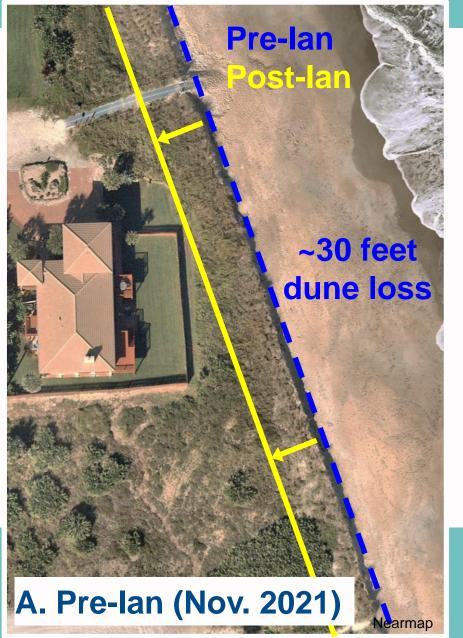


A. Pre-lan (Mar. 2022)

B. Post-Nicole (Nov. 2022)



Storm Impacts (Sea Colony, R-17)








Storm Impacts (Painters Hill, R-51)

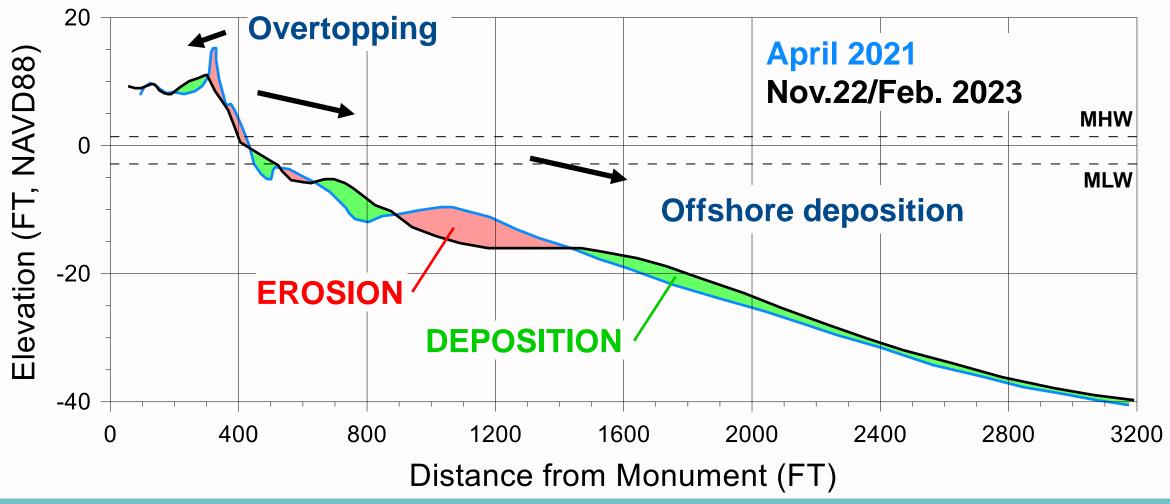








Typical Profile Response







Storm Impact Summary

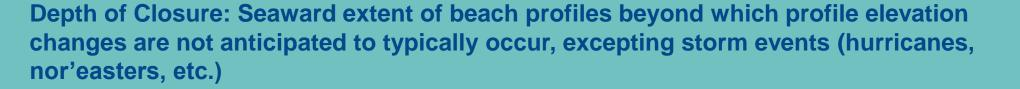
Countywide (R-1 to R-101):

- > -1.9 Mcy (-20 cy/ft) loss above Depth of Closure
- > -550,000 cy (-5.7 cy/ft) loss above +6' NAVD (dune toe)
- > -16 ft average retreat at +6' NAVD

• North County (R-1 to R-65):

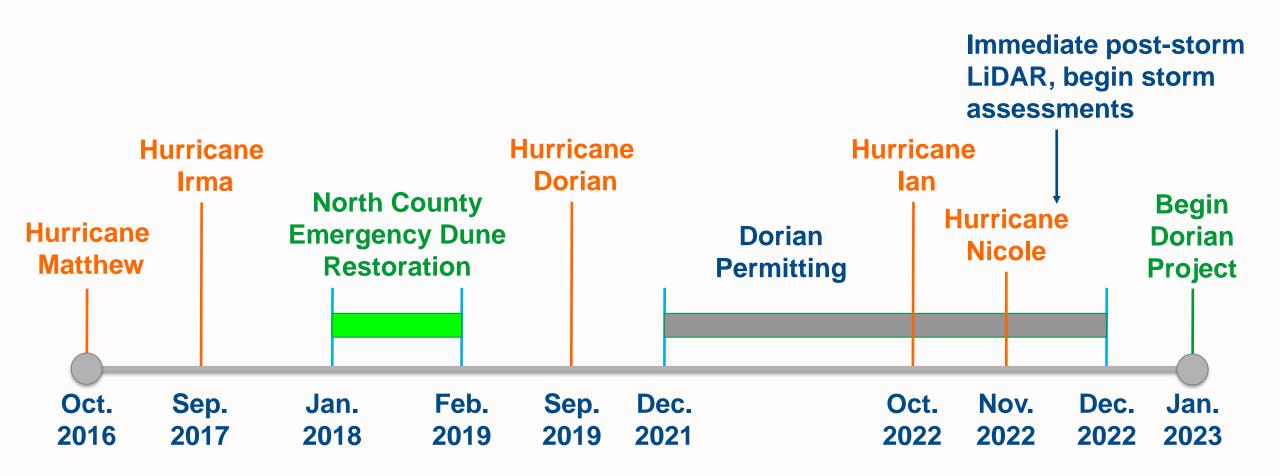
- > -1 Mcy (-16 cy/ft) loss above Depth of Closure
- > -400,000 cy (-6.5 cy/ft) loss above +6' NAVD (dune toe)
- > -16 ft average retreat at +6' NAVD





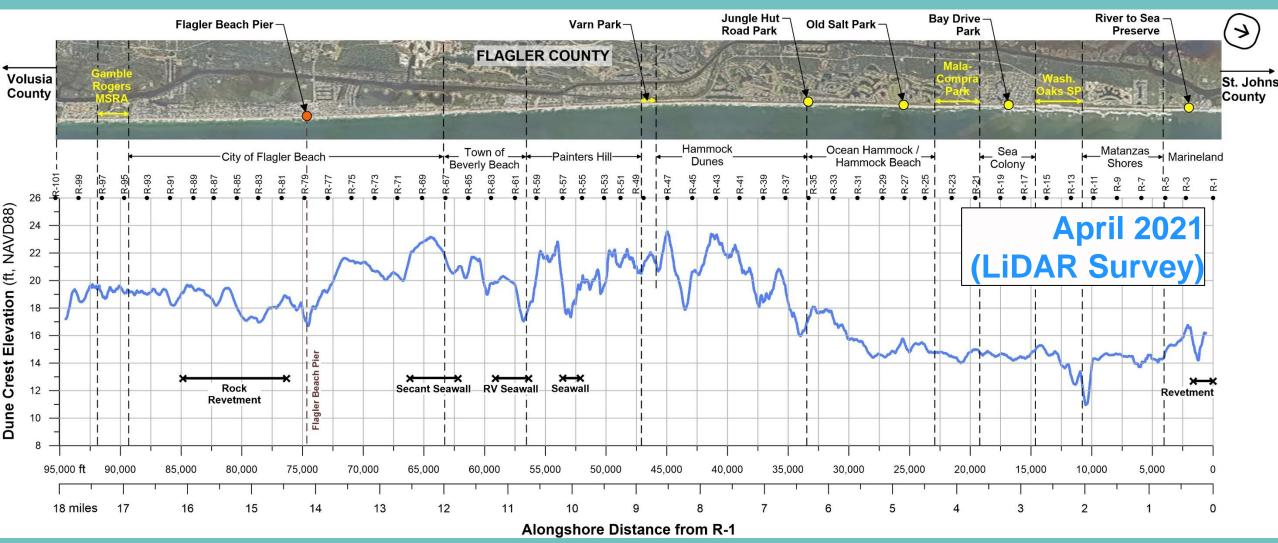


Timeline of Events





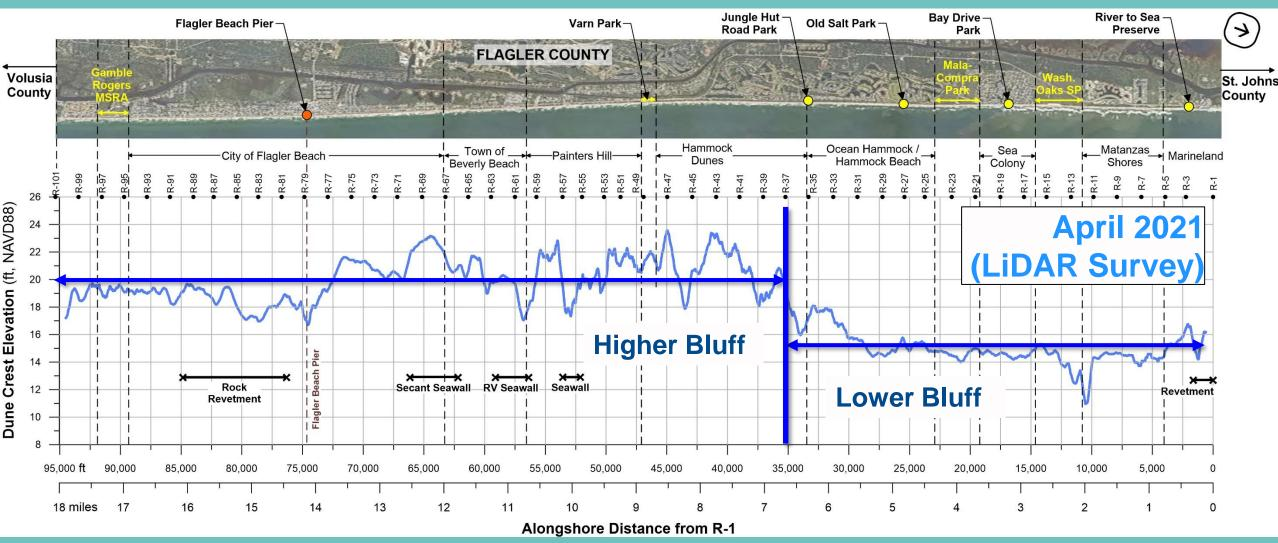








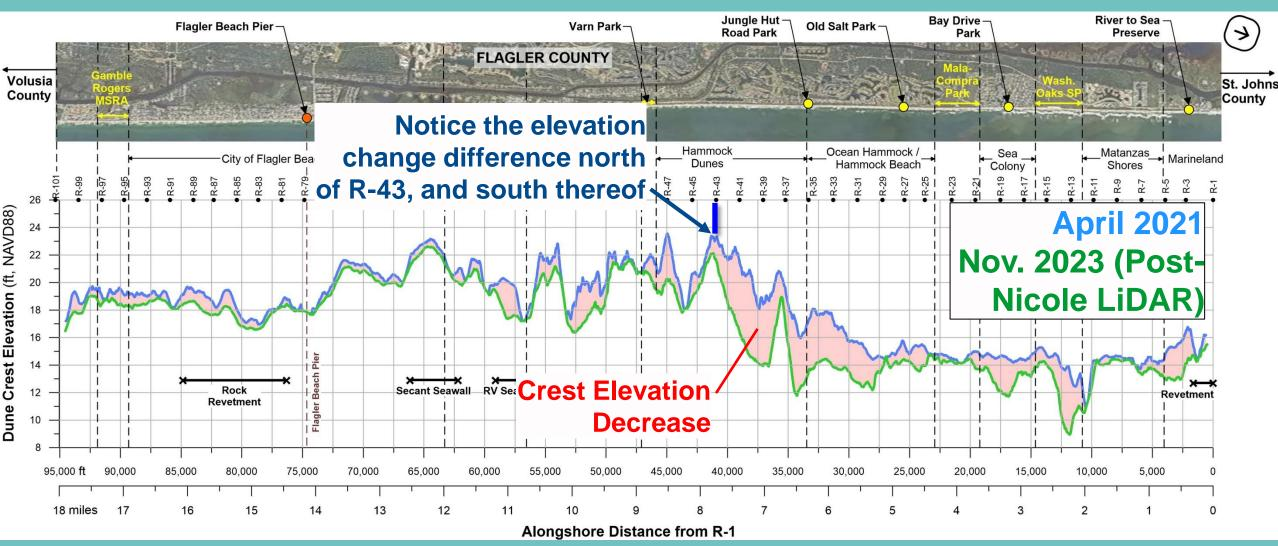








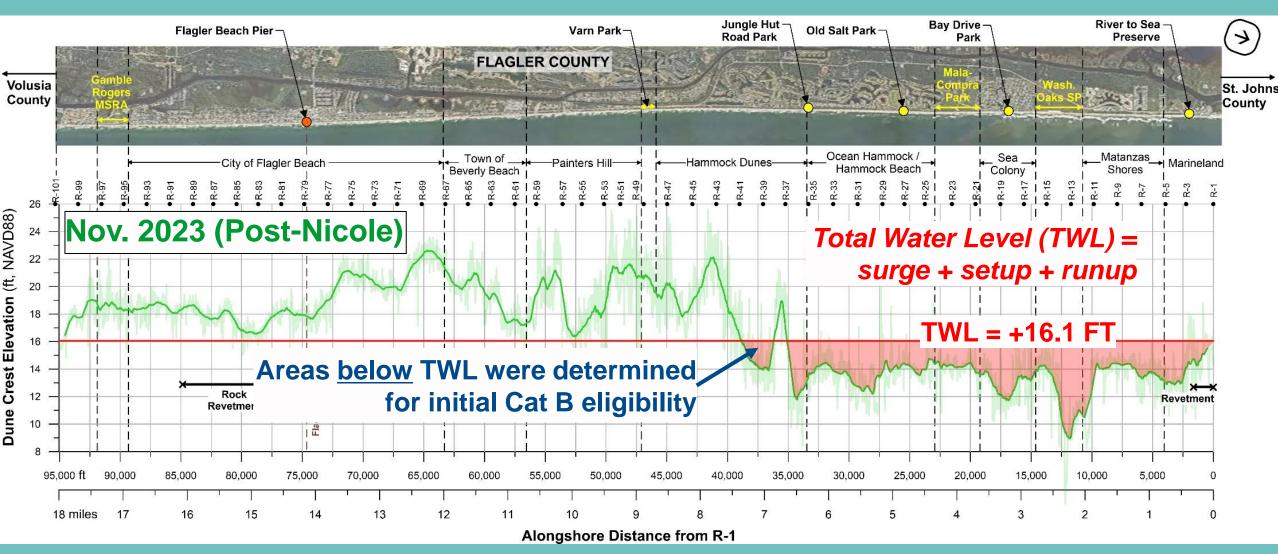






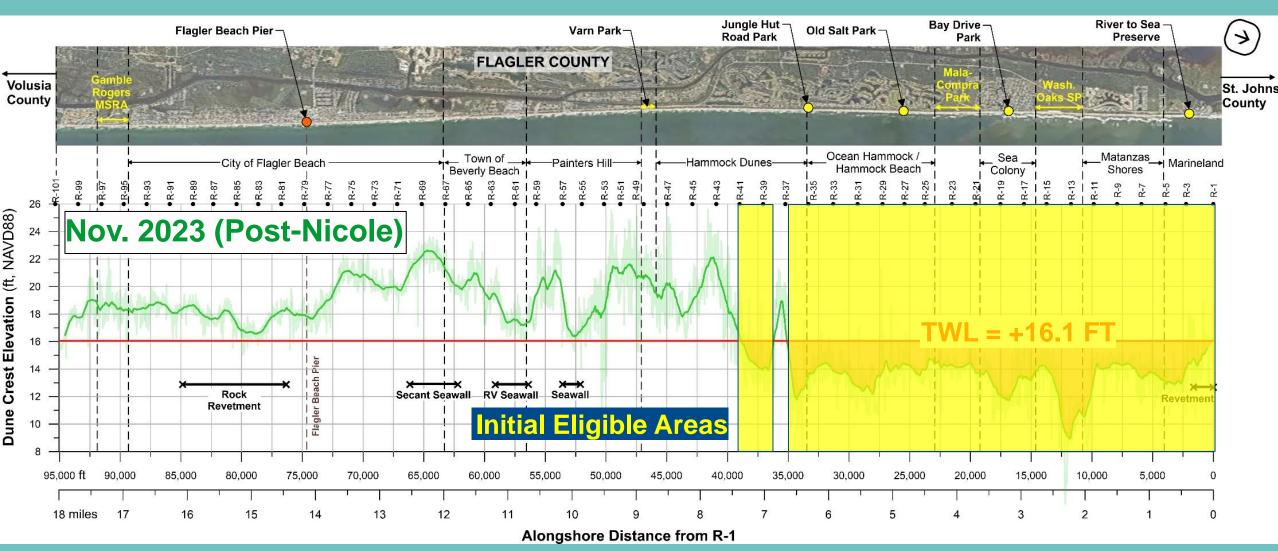






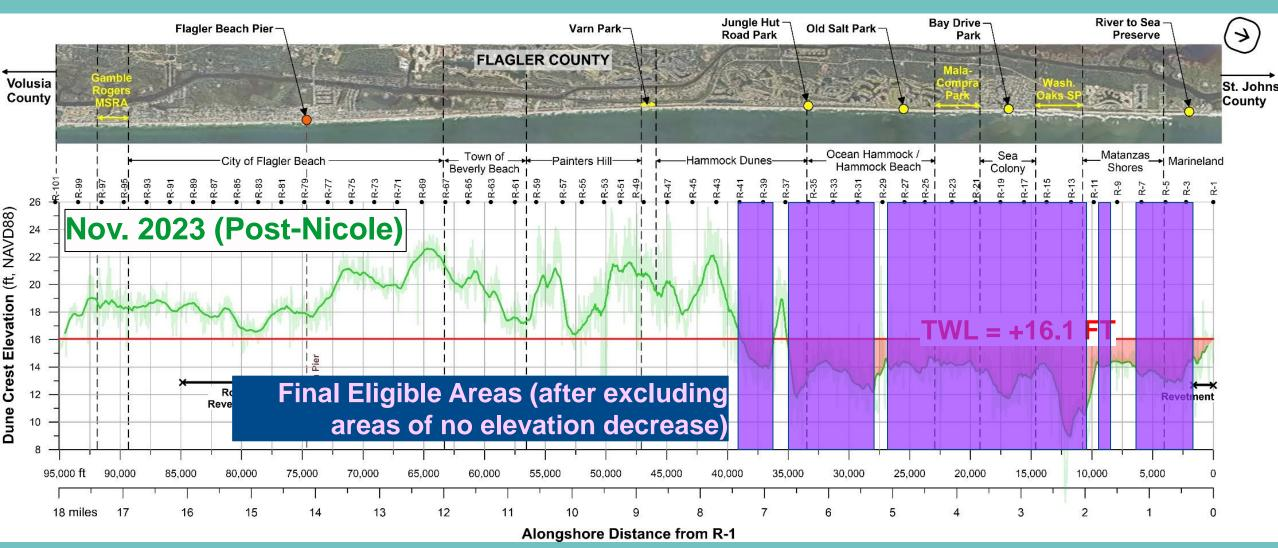






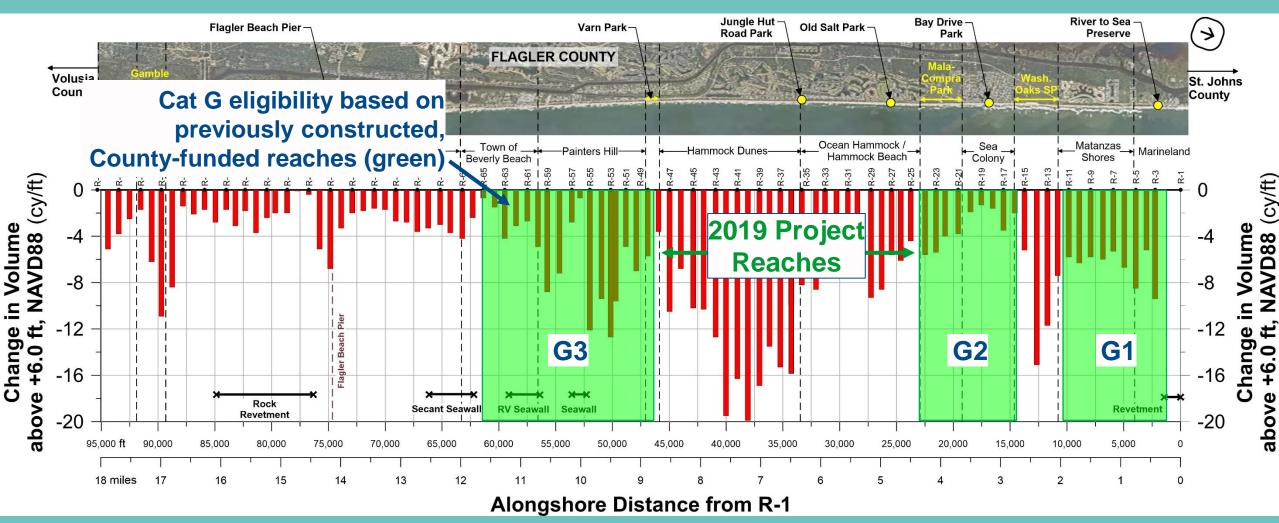
FEMA Cat B Eligible Areas





FEMA Cat B Eligible Areas



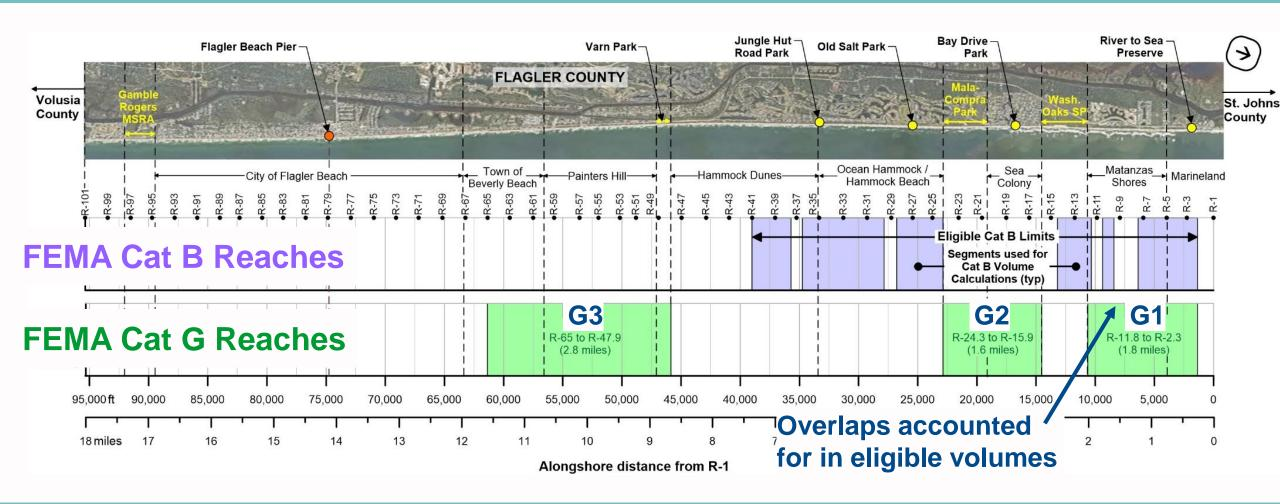








FEMA Eligible Volumes



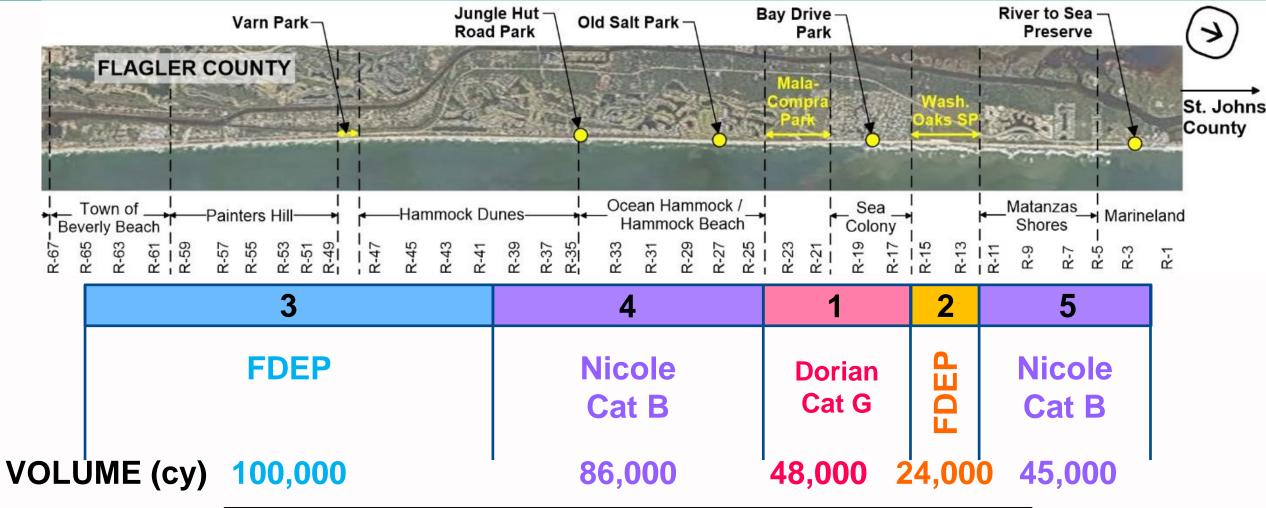


Cat B Eligible Volume: ~134,000 cy

Cat G Eligible Volume: ~140,000 cy (lan: ~63,000 cy, Nicole: ~77,000 cy)



2023 Project Areas and Funding Sources





2023 Placed Volume ~303,000 cy (~5.3 cy/ft)



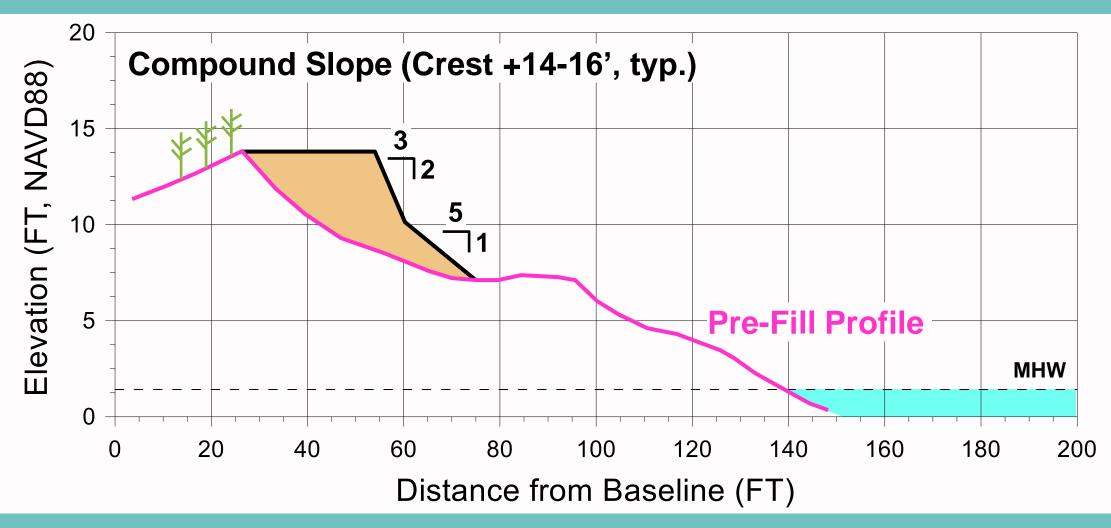
Upland Sand Sources







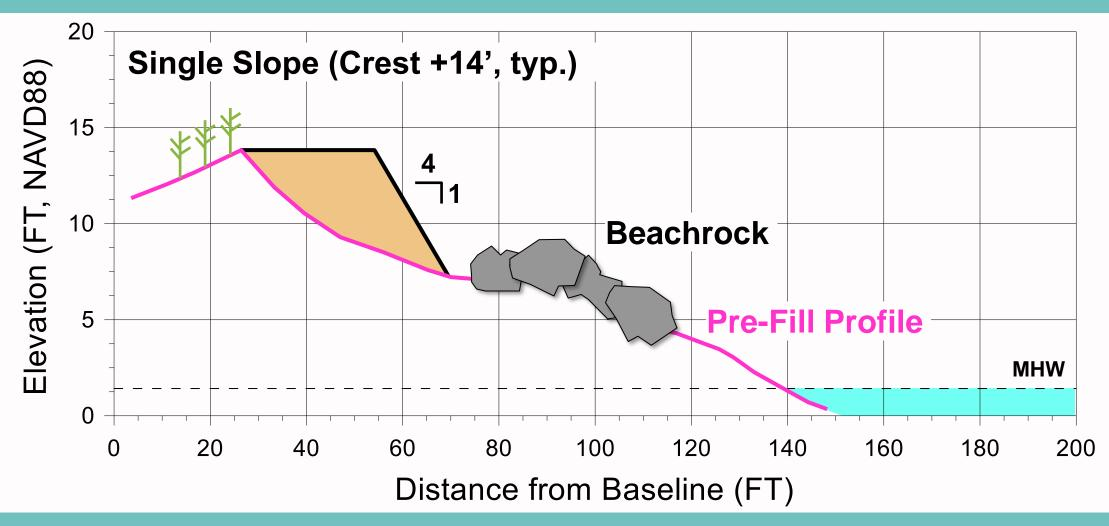
Typical Dune Fill Section





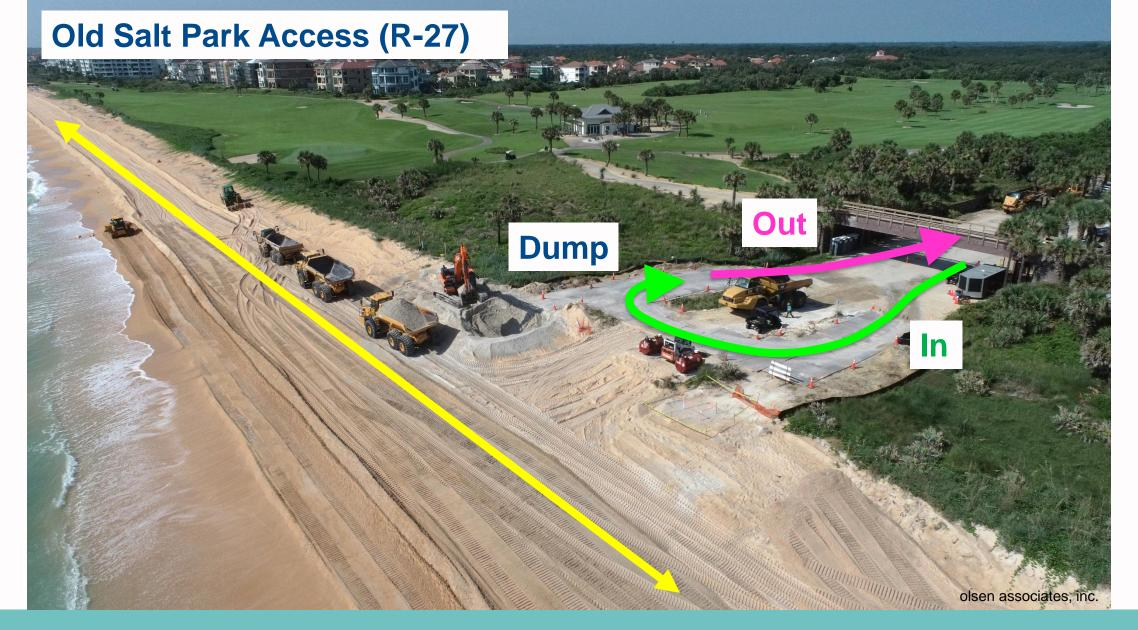


Typical Dune Fill Section




























Summary

- 2023 projects restored 10.8 miles of eroded dune (R-2.3 to R-65):
 - > Contractor (Eastman) placed ~303,000 cy (~5.3 cy/ft) of upland sand
 - Widening of dune by 23 feet, average
 - Entire dune vegetated after placement
 - > Total project cost: \$22.9M (\$75/cy)











